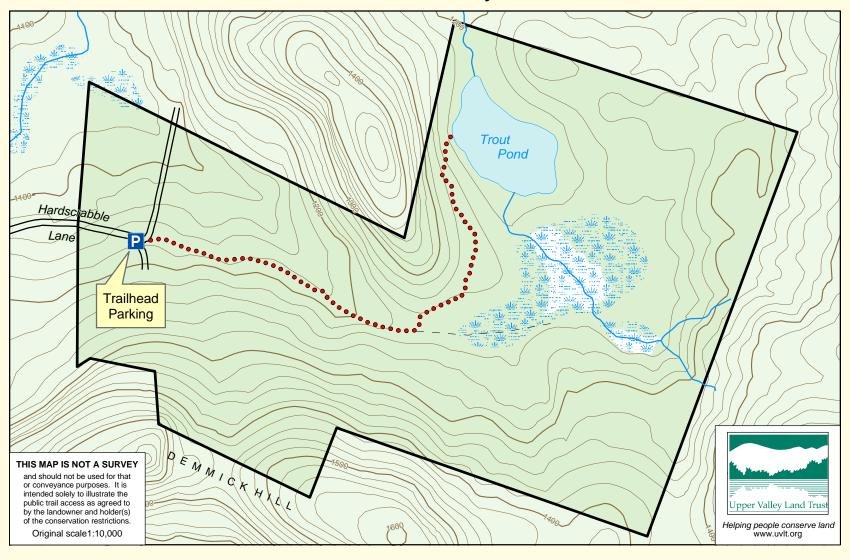
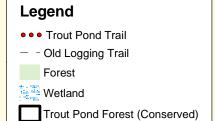

Trout Pond Trail, Lyme, NH









Trout Pond Trail Distance (one way): 0.9 miles

Map prepared by Upper Valley Land Trust, March, 2005.
Contour interval: 20 ft.
Map Data Sources:
Topographic Base Map: NH GRANIT, tile 81.
Orthophoto Base Map: NH GRANIT tile 81 (1992).
Boundaries: from Lyme Conservation Commission, Lyme digital tax maps, UVLT records.
Contours, Trails, Roads: Digital map data from Lyme Conservation Commission, edited.
Forest, wetlands, streams: Interpreted from orthophoto and topographic base map, and from digital data from Lyme Conservation Commission.

Map Projection: NH SPCS, NAD83, ft.